











Orolia Ltd Silver Point Airport Service Road Portsmouth PO3 5PB United Kingdom

Tel: +44 (0) 23 9262 3900 Fax: +44 (0) 23 9262 3998 E-mail: sales.mcmurdo@orolia.com www.mcmurdomarine.com



Distributors and agents throughout the world



Dealer:

McMurdo the Brand

McMurdo is a brand of marine safety and emergency location beacon products, manufactured by McMurdo Ltd. The brand originated in the 1940's, and since that date has been involved in designing and manufacturing marine safety products.

The first McMurdo COSPAS-SARSAT approved EPIRB was produced in 1989, and McMurdo further galvanised its position as a leading brand in safety equipment technology in 1992, with the release of the first McMurdo GMDSS approved Search And Rescue Transponder (SART). McMurdo products have continually led the way in the functionality and accuracy of emergency location beacons, launching a PLB (Personal Locator Beacon) for use on land and sea in 2000. In that same year, GPS technology was introduced to both the EPIRB and the PLB.

2009 saw the launch of the groundbreaking, ultra compact Fast Find 200 range of PLBs, and 2010 the introduction of cutting edge technology with the Smartfind S5 AIS SART.

The McMurdo brand name stands for high quality products, which utilise the latest technology. Organisations such as the Royal Navy, the US Coastguard and countless commercial organisations around the world understand the importance of ultra-reliable high quality equipment, which is why they have chosen McMurdo products for their vessels and their crew.

McMurdo products are used globally, on land and at sea. Where safety is important you will find McMurdo.



Service and Spares

McMurdo Ltd has a complete customer service operation that handles the repair and servicing of our full range of products. From scheduled beacon battery changes, to the service and repair of McMurdo products, our team is here to help.

Our in-house service department operates in support of our worldwide service agents, who are fully trained and certified to service and repair McMurdo equipment. For your nearest service agent please visit www.mcmurdomarine.com.

Contents

How does an EPIRB work?	4
EPIRBs (Smartfind)	6
Personal Locator Beacons (Fastfind)	8
Accessories	10 & 13
Smartfind S10 AIS Beacon	14
Handheld VHF Radios	16
SART (Search And Rescue Transponder)	18
AIS SART	20
Navtex	22
GMDSS Navtex Receiver	23
Technical Specifications	24
Glossary	33

How does an EPIRB work?

An Emergency Position Indicating Radio Beacon (EPIRB) or Personal Locator Beacon (PLB) is used to alert search and rescue services in the event of an emergency. They do this by transmitting a coded message on the 406 MHz distress frequency. This message is relayed via satellite and earth stations to the nearest rescue co-ordination centre.

406 MHz EPIRBs and PLBs work with the Cospas-Sarsat satellite system which provides true global coverage.

COSPAS-SARSAT System Overview

**MARCH PERCHE
SETLIFE

**TOTAL PROPERTY OF THE PERCHE PER

The GPS enabled EPIRBs and PLBs have built-in transmitters that will typically alert the rescue services within 3 minutes. These models are capable of providing positional accuracy of +/- 62 Metres and position updates every 20 minutes, given a clear view skyward.

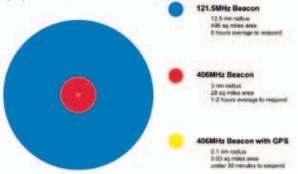
Standard EPIRB and PLBs can be located to within

5km (3 miles). The coded message identifies the exact vessel to which the EPIRB is registered, or the person the PLB is registered to. This information allows the rescue services to eliminate false alerts and launch an appropriate rescue.

All McMurdo EPIRBs and PLBs also have a secondary distress transmitter. This transmits on 121.5 MHz and is used for "homing" purposes. When the rescue services get close, this allows them to direction find on the signal. To cater for searches at night, EPIRBs have a high brightness LED flashing light that aids final visual location.

Since its inception in 1982 the Cospas-Sarsat System has provided distress alert information which has assisted in the rescue of over 30,713 persons in over 8,387 distress situations. The Cospas-Sarsat programme assists search and rescue (SAR) activities on a worldwide basis by providing accurate, timely and reliable distress alert and location data to the International community on a non-discriminatory basis.

GPS EPIRBs



The GPS EPIRB and PLBs have been designed to further enhance the lifesaving capabilities of conventional beacons. The standard Global Positioning System (GPS) uses an array of 27 satellites and provides continuous positional information, with a typical accuracy of around 62m. A 406MHz EPIRB such as the Smartfind Plus, or PLB such as the Fastfind 210 and MaxG have a built in GPS. When the beacon is activated in an emergency, positional information is incorporated into the distress message which it transmits.

This incorporation of positional information overcomes the difficulties with location when using geostationary satellites, and can greatly reduce the time it takes for the SAR authorities to arrive on the scene. When speed of response and accuracy of location are important considerations, then the GPS EPIRB/PLB offers the best performance.

Smartfind

Available with a manual bracket or an automatic deployment housing, the Smartfind range meets the demands of recreational boaters and all classes of Commercial vessels alike. This stylish unit is available as a standard 406 MHz EPIRB or, for enhanced position location, with a built in high accuracy GPS.

Key Features

- Internationally Approved
- Transmits on 406 and 121.5 MHz
- Integrated GPS PS (Plus version)
- Non hazardous battery for safe and easy transportation
- Unique CARRYSAFE bracket available for safe transportation
- High brightness LED flashing locator light
- 60 comprehensive diagnostic and self-tests during battery life
- Once activated, will transmit for a minimum of 48 hours
- 7 year battery life
- 5 year warranty



SMARTFIND Manual EPIRB with Carrysafe bracket

The SMARTFIND Series consists of two models:

E5 SMARTFIND is a 406 MHz EPIRB designed to operate with the COSPAS-SARSAT international search and rescue system. Once removed from its CARRYSAFE mounting bracket the unit can be activated automatically by immersion in water, or manually by following the activation instructions printed on the unit.

The G5 SMARTFIND PLUS has all the advanced features of the standard E5 SMARTFIND with the addition of an integral 12 channel GPS receiver. The addition of a GPS receiver ensures

that an accurate position of a casualty is relayed to the rescue services. This can in turn improve the speed of recovery by updating the position of the beacon at regular intervals

A float free automatic housing is available for both versions of the SMARTFIND.















McMurdo PLB Range

The McMurdo range of PLBs are designed to be carried by individuals as a last resort safeguard against any life threatening incidents that may occur anywhere in the world. Whether alone or within a group, on holiday, at work, carrying out your sport or hobby, if you ever find yourself in a remote area, land or sea, without any other form of communication, the Fastfind PLB comes into its own. Once activated it transmits a unique identification signal via the international search and rescue satellite system operated by COSPAS SARSAT on 406 MHz. The signal is then quickly passed to regional search and rescue authorities who can rapidly get to the scene.

There are now four models within the McMurdo PLB range, the Fastfind Max and Fastfind MaxG, which have a 48 hour battery operation life and the new ultra compact Fast Find 200 and Fast Find 210 which will slip into the smallest pocket.

Fastfind PLB's use the same advanced technology as McMurdo EPRIB's, miniaturised into a compact and rugged, palm sized unit. They are designed to withstand the harshest of environments while still being extremely easy to operate and small enough to carry with you at all times.

Fast Find 220 PLB

FAST FIND is the most versatile 406 MHz emergency location beacon available. It is waterproof to 10 metres, only 106mm long and weighs just 150g. It will slip into the smallest pocket and users can be confident of being able to alert professional search and rescue services if they are unlucky enough to encounter life threatening situations, even in the most remote parts of the world.

FAST FIND complies with tough international standards. It operates on the global COSPAS SARSAT 406MHz search and rescue satellite communication system. The system is supported by international government search and rescue authorities around the world, so a call for help will be acted upon and fast.



- Compact, lightweight and waterproof
- Transmits on 406 and 121.5 MHz
- Global emergency alerting via COSPAS-SARSAT satellites
- 50 channel integral GPS
- 60 comprehensive diagnostic and self-tests during battery life
- 6 year battery life
- 5 year warranty
- Minimum of 24 hours continuous operation
- SOS Morse LED flash light
- Typical alert to rescue services 3 minutes
- Simple three-stage activation
- Flotation Pouch included













Fastfind 220 with integral 50 channel GPS











Flotation Pouch

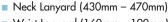


Fast Find 220 PLB Accessories

A range of accessories are available to personalise the usage and carriage of the Fast Find 200 / 210 PLB, these include:

- Universal Pouch (yellow)
- Belt Pouch (black)

10







Fastfind MaxG PLB

The Fastfind MaxG brings added endurance to safety with 48 hour operational battery life at temperatures as low as -20°C.

The battery packs have a five year storage life and are easily user replaceable.

Fastfind MaxG has a unique discreet antenna deployment system with simple three-stage, manual operation to prevent any risk of accidental or false activation. In its stored state, the antenna is completely hidden from view and fully protected against rough handling. Once deployed, the antenna automatically springs into the optimum position ready for use.







The Fastfind MaxG's integral GPS receiver gives a typical positional accuracy of +/- 62 metres and new position updates every 20 minutes, significantly reducing the normal search area from a 28sq nm area, when given a clear view skyward. MaxG also has visual indication of GPS position acquisition.



- Internationally approved
- Compact and lightweight
- Waterproof to 10 metres
- Buoyant
- Transmits on 406 and 121.5 MHz
- Global emergency alerting via COSPAS-SARSAT satellites
- Integral GPS
- Minimum of 48 hours continuous operation
- Typical alert to rescue services 3 minutes
- Simple three stage activation
- Carry pouch and lanyard included
- 60 comprehensive diagnostic and self-tests during battery life
- 5 year battery life
- User replaceable battery
- 5 year warranty

Carrying the Fastfind could not be simpler.
Supplied with a strong but flexible lanyard cord
and a smart carry pouch, the PLB is easy and
convenient to carry with you at all times.



McMurdo's PLB range consists of the following models:

Operation life at minim	ure		
	GPS	-20°C 48 hour	-20°C 24 hour
Fastfind 220	•		•
Fastfind MaxG PLB	•	•	
Fastfind Max PLB		•	

The Fastfind range of PLB products from McMurdo provide professional mariners, fishermen and those involved in outdoor adventure activities with the very best chance of being found without delay in the event of an emergency.

PLB's are intended for use within the maritime and land environments where permitted by national administrations.

The Fastfind PLB Dive Canister

This waterproof aluminium housing enables a diver to carry the Fastfind PLB to depths of 150m (500ft), with the assurance that once they have returned to the surface they have the security of having access to the Fastfind PLB if there are any threats to their safety.



- Dimensions 162mm x 93.5mm
- Weight 900g

Accessories



Grab Bag

Designed for marine and land use, this waterproof and buoyant Grab Bag is perfect for holding emergency equipment.

- High visibility
- Buoyant
- Waterproof
- Dimensions 35cm x 15cm x 24cm

Grab Bag XL

Made from high quality material the Grab Bag XL has an external EPIRB pouch and flare stowage pockets.

- Buoyant
- Waterproof
- Watertight zip and velcro closure
- Carry handles and shoulder strap
- Large capacity 44cm x 22cm x 30cm






AIS Beacon

An AIS beacon is a new, innovative personal safety device that incorporates both AIS (Automatic Identification System) and GPS technology. The AIS beacon has been designed to aid the speedy local retrieval of personnel/crew members who find themselves in difficulty at sea.

An AIS beacon transmits target survival information, including structured alert messages, GPS position information and a unique serialised identity number. AIS beacon target information can be viewed using standard ships AIS equipment such as Class A and Class B transponders and a wide variety of receive only AIS units. AIS equipped vessels and land based VTS stations within the local vicinity will also have visibility of the AIS-beacon signal. Whether displayed on the AIS itself or on a companion plotter or ECDIS screen, the unique alert message will clearly indicate the exact location, distance and bearing to person(s) in need of assistance.



AIS equipment* displays the alert icon (pictured above). Precise target survivor information becomes viewable when the chart plotter/ECDIS* cursor is positioned over the alert icon.

*For use with AIS enabled chart plotters, contact your chart plotter manufacturer for further info. As AIS SARTs are still very new, not all small-craft chart plotters with AIS show the correct SART icon as recommended by the IMO. At the very least, they will show the same icon as used for other craft – normally an arrow. In addition, user settings generally allow you to configure the display to show the MMSI number, which in the S10 always begins with 970. This way you can differentiate the S10 from other vessels. If in doubt, check with your plotter manufacturer how they display SARTs on screen. All new ECDIS plotters (on ships over 300 tonnes) will display the SART icon correctly

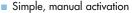
SMARTFIND S10 AIS Beacon

The SMARTFIND S10 AIS Beacon transmits a unique alert to all AIS enabled equipment within a 4 mile radius (typical). An inbuilt high precision GPS receiver provides accurate position information which is frequently updated to assist quick retrieval of persons in difficulty. The SMARTFIND S10 AIS Beacon is intended for carriage by divers, crew and anyone who carries out activities on water.



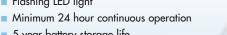






- Transmits GPS target tracking information over AIS
- Unique serialized ID
- Small and light for unobtrusive carriage
- Waterproof, buoyant and fully submersible to 60m







R1 Waterproof Handheld VHF Radio

The R1 VHF radio is designed specifically to meet worldwide legislation, and exceeds the demanding IMO requirements for GMDSS survival craft radios. It is 100% waterproof and designed to cope with the toughest marine environments, making it an ideal "Fit and Forget" item.

- Tough, reliable, 100% waterproof and drop proof
- Exceeds GMDSS specification for use in Survival Craft
- Easy to use
- Three channels: 6, 13 and 16
- Floats
- Long life lithium battery
- Test battery available



R2 Handheld GMDSS VHF Radio

The McMurdo R2 GMDSS fully featured 19 channel VHF radio fits securely and comfortably in the palm of the hand. The R2 GMDSS has been built to meet the latest stringent IMO, GMDSS and ETSI standards. This reliable and easy to use radio is 100% waterproof and drop tested to cope with the toughest marine environments.

- Fully featured all 19 Simplex channels as permitted by GMDSS legislation
- Superior voice quality and fully waterproof
- 2.5 watts RF output
- Selectable dual/tri watch function
- Priority channel
- All channel memory scan
- 8 hour battery life at -20°C
- Variable LCD display illumination
- Approved to latest GMDSS, IMO, ETSI Resolutions











A SART is a 'search and rescue locating device' designed to assist in survivor craft location during search and rescue operations.

The SART is primarily intended for fitment by SOLAS vessels under carriage requirement rules. SOLAS fitting rules differ depending on type and size of vessel and survival craft. In general, at least one search and rescue locating device is carried on each side of every passenger and cargo ship over 500 gross tons. Smaller SOLAS classified vessels are required to carry at least one search and rescue locating device.

The SART should be stowed on board in a location where it can be rapidly placed in any survival craft. Once activated, the SART may be suspended inside the survival craft or mounted in an elevated position using the integrated extending pole.



© S4 Rescue Radar SART

The S4 Rescue Radar SART is a 9GHz X-band radar transponder which offers proven reliability. Extremely simple to use, the S4 Rescue can be operated even with gloved or wet hands. Its compact design makes it suitable for packing in liferafts or as a carry off device.

When a radar signal is received from a ship or aircraft, the S4 Rescue automatically transmits a response signal, which clearly identifies the survival craft on the radar screen by means of a stream of 12 in-line dots. Once activated, the S4 will remain in standby mode for over 96 hours.

The S4 Rescue has been designed for reliable operation in the toughest of marine environments.

- Ship or survival craft options
- Waterproof to 10mtrs
- Buoyant
- Compact and lightweight
- Replaceable, 5 year battery pack
- Audio/visual indication of operation
- Built-in test facility
- Integral lanyard
- Mounting options internal/external









Smartfind S5 AIS SART

20

The new Smartfind S5 AIS SART is a manual deployment survivor location device intended for use on life rafts or survival craft. It meets IMO SOLAS requirements and is an alternative to a Radar SART. Compact, easy to operate and deploy, the Smartfind S5 AIS SART is a portable device packed inside a quick release carry off bag for quick evacuation.

Smartfind S5 AIS SART transmits target survivor information including structured alert messages, GPS position information and serialised identity number. Once activated the Smartfind S5 AIS SART transmits continually for a minimum of 96 hours. An inbuilt high precision GPS provides accurate position information to assist in quick recovery of survivors.

Whether wall mounted in the ships bridge or packed inside a survival craft, the highly visible and buoyant carry case affords maximum protection.









Key Features

- Internationally approved
- Ship or Survival craft options
- Waterproof to 10m
- Buoyant/floats
- Rugged, compact and lightweight
- Non-hazardous battery for safe and easy transportation
- Minimum 96 hour operational battery life
- 6 year battery life
- Visual indication of operation
- Built-in test facility
- Integral lanyard
- Mounting options Internal/External
- Comes complete in its own carry case





NAVTEX

22

NAVTEX is a system for broadcast and automatic reception of maritime safety and weather information. NAVTEX provides ships with navigational and meteorological warnings and urgent information through either on-screen display or automatic printouts from a dedicated receiver. NAVTEX is a component of the IMO/IHO Worldwide Navigational Warning Service (WWNWS) defined by IMO. It is also included as an element of the Global Maritime Distress and Safety System (GMDSS).

NAVTEX messages are transmitted worldwide from local stations that provide services targeted at local users and passing ships. Users can set their NAVTEX Receiver to pick up specific message types and reject others. Messages such as navigational and meteorological warnings and search and rescue information are non-rejectable, to ensure that ships are always updated with the most vital information. Users can choose to receive information from the single transmitter that serves the sea area around their position, or from a number of different transmitters. A full listing of all Worldwide NAVTEX services is published in the Admiralty List of Radio Signals Volume 5 and regularly updated through the notice to mariners update service.

GMDSS Navtex Receiver



Tri Channel Professional Colour NAVTEX Receiver

The SMARTFIND Global Maritime Distress and Safety System (GMDSS) NAVTEX provides clear and up-to date NAVTEX maritime safety information. Three parallel digital receivers simultaneously provide tri-channel monitoring of the international 518 KHz English language service, 490 KHz national language and the 4209.5 KHz long range NAVTEX services. It can either be operated as a stand-alone unit or as part of an integrated navigation or bridge system. SMARTFIND GMDSS NAVTEX is suitable for use on all types of commercial vessel.

- Large 6" colour display
- Simple and intuitive to use
- Easy to read extra large font
- Tri-channel simultaneous reception
- ESM® Enhanced Signal Monitoring
- Printer output
- GPS interface capability
- INS and ECDIS interface capability
- Range of antennas available



Smartfind & Smartfind Plus

Approvals Satellite system Cospas-Sarsat T.001/T.007

> IEC 61097-2 Europe

Marine Equipment Directive USA USCG/FCC approved

FCC ID: KLS-XX-X

Worldwide IFC 61097-2

Meets IMO resolution A.662(16); A.694(17);

A.810(19); A.696(17)

Operating frequency 406 MHz Transmitter 406.040 MHz ±1 kHz

> Power output 5 W typical Modulation Phase (16K0GID)

121.5 MHz Homer Operating frequency 121.5 MHz ±3.5 kHz

Power output 50 mW radiated typical Modulation Swept tone AM (3K20A3X)

GPS Receiver

1 57542 GHz (Smartfind Plus only) Centre frequency

Sensitivity -175 dBW minimum

Satellites tracked 12 max Strobe light Type High intensity LED

Lithium manganese dioxide **Battery** Type

> Operating life 48 hours minimum

Shelf life 7 years storage

-20 °C to +55 °C Environment Operating temperature $(-4^{\circ} \text{ F to } +131^{\circ} \text{ F})$

Storage temperature -30 °C to +70 °C

 $(-22^{\circ} \text{ F to } +158^{\circ} \text{ F})$ Automatic release depth 4 metres max. (13 feet)

Physical Weight 770 grams (1.7 lb)

Height of body 21 cm (8.2 inches) Lenath of antenna 18 cm (7 inches)

This device complies with the GMDSS provisions of part 80 of the FCC rules. The GPS module (where fitted) complies with the relevant sections of

IEC 61108-1: 2003.

24

Fastfind 220

406 Beacon Specification Standards applied

COSPAS-SARSAT T.001/T.007 class2 RTCM SC110 STD 11010.2 ETSI EN 302-152-1 AS/NZS 4280.2 NSS-PLB06

Environmental

Altitude

Physical

GPS.

UPDATE

Exterior Finish Highly visible yellow

Waterproof to 10m (30ft) (IP 58, IPX8) Sealing Operating temperature Class 2, -20°C to +55°C (-4°F to +131°F) Storage temperature Class 2, -30°C to +70°C (-22°F to +158°F)

(40,000 feet)

Battery 6V Lithium Metal Battery Type Battery storage 6 years minimum

Battery replacement By service centre Battery use Logged by microcontroller.

Operation Activation Three stage manual activation Self test Tests transmitters, battery and light

Flash light Morse code SOS pattern (30 operations allowed)

Transportation UN 3091, not restricted, IATA SP 188 - PI 970 Air cargo

Electrical 406.037 MHz transmitter \pm 1KHz. 5W \pm 2dB

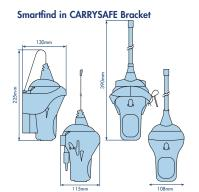
121.5 MHz transmitter ± 3KHz, 50mW ± 3dB PERP UP or DOWN Homer sweep direction

Deployable flexible vertical blade Transmit Antenna Optical Infra-red link Programming interface

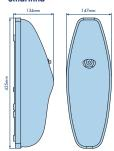
Buoyancy Category 2 will float in included accessory pouch Size (D x W x L) 34 x 47 x 106 mm (1.34" x 1.85" x 4.17")

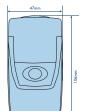
150g (5.3 oz) Weight 50 channel Receive Antenna Ceramic Patch

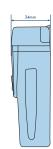
GPS Self test Position acquisition test (10 operations allowed) Part Number



Auto FLOAT FREE housing for **Smartfind**







Fastfind MaxG

Genera

Approved to COSPAS-SARSAT T.007

Class 2, TAC-184

Internationally type approved, a list of current type approvals is held in the Fastfind Max section of the McMurdo web site;

www.mcmurdomarine.com

Complies with relevant clauses

EN 60945 RTCM 76-2002/SC110-

STD V1.1

Operating temperature range Storage temperature range Operational life, Class 2 -20 °C to +55 °C -30 °C to +70 °C 48 hours minimum at

−20 °C

Category 2, manual activation

Weight 300 g
Buoyancy Buoyant
Sealing Waterproof to
5 m immersion

10 m

Battery type, Class 2 11 V lithium iron disulphide

Battery expiry 5 year storage life
Battery change User replaceable

406MHz transmitter

Temporary immersion

Frequency 406.040 MHz ± 1 kHz

Output power 5 W±2 dB
Data encoding Bi-phase L

Modulation Phase modulation; $1.1 \text{ rads } \pm 0.1 \text{ rads}$

121.5 MHz transmitter

26

Frequency 121.5 MHz +3 kHz
Output power 50 mW ±3 dB PERP
Sweep direction Programmable UP or DOWN

GPS Integral Indication of GPS position Visual

GPS Antenna Ceramic dielectric patch

Programming interface Infra-red diode

Smartfind S10 AIS Beacon

Standards Applied IEC 61097-14, 60945 (environmental/EMC),

61108 parts 1, ITU-R M.1371

Environmental buoyant

Exterior finish
Sealing depth
Operating temperature -20°C to +55°C (-4°F to +131°F)
Storage temperature -30°C to +70°C (-22°F to +158°F)

Battery

Type 6V Lithium Metal
Replacement By service centre
Use Logged by microcontroller

Operation

Activation Manual two stage
Self test (short) Battery use indication

GPS Self test (long) SART TEST transmission with GPS position

Transportation

Air cargo IATA UN 3091, not restricted

Classification PI970 Section II

Electrical AIS Transmitter

Frequency AIS channel 1- 161.975 MHz, AIS channel 2 - 162.025 MHz

Power 2W nominal Transmit antenna Integrated PCB

AIS messages Message 1 (UID, GPS position, SOG,COG,UTC) transmitted Message 14 (MOB-ACTIVE or MOB TEST)

Unique ID number Factory programmed

GPS receiver

GPS type 50 channel
Antenna type Ceramic patch
GPS position update Every minute

Physical

Length 199mm (7.8") Diameter at widest point 51mm (2.0") Weight 186g (6.5oz)

Deployment

Hands free Belt or arm pouch with head band strap included Hand

held Wrist lanyard included Security lanyard fixing point

Functional

First transmission After 15 seconds (no GPS)

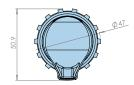
Range 4 nautical miles (typical) Secondary location device Flashing white LED

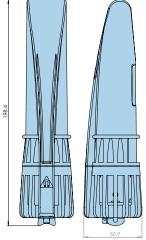
and status indicator

Part Number

Smartfind S10 98-051-001A

AIS Beacon retail pack





27

R1 VHF Radio

Approved to ETS300-225/A1: 1997 plus relevant section IMO,

ITU, SOLAS

FCC part 80, (CFR47) GMDSS rules EU MED

(Ship's Wheel) approved

EMC Standard EN 300 828: 1998

Weight: less than 400 g

Temperature: -20°C to +55°C working, -30°C to +70°C storage

Battery: Primary (lithium)
Battery storage life: 4 years

Battery life: 12 hours (10%/10%/80% duty cycle-transmit/

receive/squelched)

Channels: Ch 6, 13 and 16
Water resistance: Waterproof to a depth of 1m

Buoyancy: Unit will float

TRANSMIT

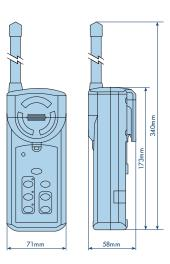
Output Power: 0.5 watts ERP
Current Consumption: 350mA

RECEIVE

28

Audio Output Power: 0.4 watts (1kHz tone, 3kHz deviation)

Current Consumption: 150mA at rated audio power 10mA squelched



R2 VHF Radio

General Performance and Approvals: in accordance with the minimum requirements of ETS300-225. IMO Resolutions A 694(17) and A809 (19)

ITU regulations appendices 18 and 19

SOLAS 1974 and amendments

EN 60945 (EMC)

EU Marine Equipment Directive (Ship's Wheel)

FCC Part 80 GMDSS Rules (CFR47)

RF output power: 2 settings 2.5 Watts/1 Watt

Number of channels: 19 Simplex channels (6,8,9,10,11,12,13,1 4,15,16,17,67,68,69,71,72,73,74,77) as

permitted by GMDSS legislation

Frequency range: 155–163MHz
Receiver A.F output power: 0.4 Watts

Operational function: Dual watch. Scan memory. Squelch. Volume.

Scan all (with delete). Scan Priority. Tri-watch (16, priority, working channel). All the above subject to requirements of national regulatory

authorities.

Illumination: Channel up/down, on/off, high/low power

Display: LCD indication of channel and other

operational parameters

Antenna: Removable – stud mounted for strength
Weight: Radio with Lithium battery 370g

Operating temperature: -20°C to +55°C Storage temperature: -30°C to +70°C

Waterproof: Fully submersible to a depth of 1m including a

45°C thermal shock

Drop resistance: Will withstand a 1m drop on any face onto a

hard surface

Environment: Corrosion proof, UV resistant, oil resistant

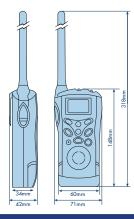
Battery life: Lithium 8 hours minimum at -20°C

(10% high power transmit, 10% receive,

80% squelched)

Lithium battery storage life: 4 years

NiCad battery option



29

S4 SART

Dimensions:

30

9.2-9.5 GHz, sensitivity better than -50 dBm Receiver Response: Transmitter Response: 12 forward and return sweeps through the range 9.2-9.5 GHz.

Nominal sweep times 7.5 _s forward and

0.4 _s return.

Radiated Power (ERP): Not less than 400 mW (+26 dBm)

Duration of Operation: 96 hours in standby condition followed by a minimum 8 hours of transmission while being continually interrogated with a pulse repetition

frequency of 1 kHz.

-20°C to +55°C operational Temperature Range: -30°C to +65°C storage

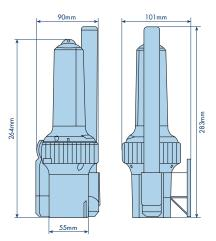
Effective Antenna Height: 1 metre or greater

Weight: 360g (without mast or bracket)

510g (with mast) 530g (with mast & bracket)

264mm long x 90mm diameter

Battery replacement interval: 5 years



Smartfind S5 AIS SART

Beacon Specification Standards applied

AIS SART IEC 61097 -14, IEC 60945 Radio ITU-R

GNSS / GPS IEC 61108-1 IMO MSC.246(83)

IMO AIS SART Туре

AIS Transmitter

Battery

Physical

Operation Manual activation switch Protected by anti tamper

Self test

GPS and indicators.

AIS1, 161.975 MHz Operating frequency AIS2, 162.025 MHz

M.1371

Non float free

-20 °C to +55 °C

Checks transmitter, battery,

1 W EIR Power output AIS message type 1, 14 Modulation **GMSK**

Integrated vertical element Antenna

Lithium metal Туре Operating life 96 hours minimum Storage 6 years Service Replaceable

GNSS GPS 20 channel

Environment Operating temperature

-30 °C to +70 °C Storage temperature Waterproof Immersion to 10m Floats

Buoyancy Exterior Finish

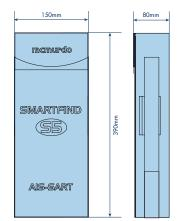
Highly visible orange Compass safe distance 0.2m

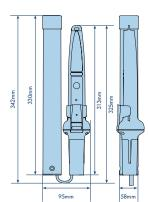
Weight (main unit) 160 grams Weight, (including pole) 450 grams 155 cm

Length including pole extended Lanyard 10 m, 50Kg breaking strain

940g H390 x D80 x W150 (mm) Stowage case (packed) Mounting

Bulkhead bracket 230g





GMDSS Navtex Receiver

Display 6 inch, ½ VGA (480 x 320 pixels) Daylight viewable colour STN with adjustable backlight and screensaver

Backlight/contrast key, Enter key, four soft menu keys, Controls

Tracker pad

Receivers Receiver A, Frequency 518kHz

Receiver B. Frequency 490kHz Receiver C, Frequency 4209.5kHz Sensitivity <2 microvolts Frequency stability +/- 10Hz

15 way D-type, Power, Alarm & COM 1 data Connectors

(2m cable supplied with connector pre-wired) 9 way D-type, Printer/COM 2

Antenna connector, 50 ohm TNC Ground connector, 1/8" Spade terminal

COM 1, RS422 (NMEA 0183) IEC 61162-2 serial port Data interface COM 2, RS422 (NMEA 0183) IEC 61162-1 serial/printer

Baud rate, 4800, 38400, 115200

NMEA sentences supported (in priority order) RMC, GLL, ZDA for UTC and NRX, NRQ, NMK, ACK, ALR

for NAVTEX functions

Alarms Vital/SAR message receipt (internal buzzer)

Alarm state NMEA message data output COM1/COM2 Remote alarm relay contact 1A @ 120VAC/ 24VDC

12 V DC @ 100mA (selectable) Antenna voltage output

50 ohm, dual band 490 -4209.5KHz active or passive Antenna type (option)

NAVTEX message memory 300 x 500 character messages per receiver (minimum)

Dimensions

219W x 151H x 76D mm (excluding connectors) Weight 1100g (including bracket)

Environmental Operating Temperature Range -15° to +55°c

Storage Temperature Range -20° to +55°c Humidity 0 to 95%, non-condensing

Compass safe distance 0.87m

Mounting Desk-top or bulkhead (flush panel fixing kit included) Voltage range 12/24 V DC nominal (10.8 V to 31.2 V) Power

Consumption, with backlight on 8.6 W @ 24 V DC

Internal auto resettable fuse @ 1.8 A DC

Technical Standards IMO Resolutions, MSC.148(77) A.2.1 (17), SOLAS Regulation IV/7.1.4, ITU-R M.540-2, ITU-R M.625-3, IEC

60945-4, IEC 61162-1, -2, IEC 61162-2, IEC 61097-6

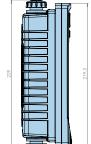
Additional Sales Options

ANA1 light duty active NAVTEX antenna with 20m cable and stand-off bracket

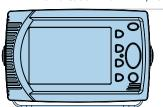
ANA2 heavy duty active NAVTEX antenna with PL socket Type A stand-off mounting bracket for ANA2

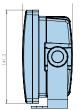
Type B long reach stand-off mounting bracket for ANA2

Type C deck mount bracket for ANA2 Antenna Cable kit for ANA2, 20m



32





Glossary

AIS SART

Automatic Identification System Search And Rescue Transmitter.

Automatic Activation

An EPIRB that is activated when it comes in contact with water.

Automatic Deployment

An EPIRB that is automatically released from its housing when the integral HRU is submerged.

Category 1 EPIRB
An EPIRB that is automatically deployed and activated when in contact with water. The EPIRB may also be manually deployed and activated.

Category 2 EPIRB

A manually deployed EPIRB. Once removed from its bracket this EPIRB will be automatically activated when in contact with water, or can be manually activated.

Class 1 EPIRB or PLB

Rated to operate down to -40°C.

Class 2 EPIRB or PLB

Rated to operate down to -20°C.

COSPAS-SARSAT

International satellite system for search and rescue. A joint operation between France, Canada, Russia and the USA who monitor the 406 MHz satellite system.

EPIRB

Emergency Position Indicating Radio Beacon.

Federal Communications Commission (USA).

GEOSAR

Geostationary Search And Rescue system. Part of the COSPAS-SARSAT satellite system.

Global Maritime Distress and Safety System.

Hydrostatic Release Unit. A release mechanism activated by water pressure.

International Maritime Organisation.

Low-altitude Earth Orbiting Search And Rescue System.

Local User Terminal. A ground receiving station that picks up the initial EPIRB signal and relays it to the Mission Control Centre. The LUT also calculates the position the signal was transmitted from.

Glossary

Manual Activation

An EPIRB that is activated by the user.

Manual Deployment

An EPIRB that is released from its bracket by hand. McMurdo EPIRBs are available with either a manual "Carrysafe" bracket or an Auto Housing.

MCA

Maritime and Coastguard Agency (UK).

MCC

Mission Control Centre. The MCC manages satellite information from the LUT and sends an alert to the Rescue Coordination Centre for the region.

MED

Marine Equipment Directive. European certification for equipment that meets the standards required by the IMO and SOLAS.

MOB

Man Overboard.

ΝΟΔΔ

National Oceanic and Atmospheric Administration (USA).

DLD

Personal Locator Beacon.

BDI

Radio Direction Finder.

RNL

Royal National Lifeboat Institute.

SAR

Search And Rescue.

SART

Search And Rescue Transponder

SOLAS

Safety Of Life At Sea. Minimum standards of safety set out by the International Maritime Organisation.

S-VDR

Simplified Voyage Data Recorder.

HIN

Unique Identifier Number programmed into an EPIRB or PLB.

USCG

United States Coast Guard.

Awarded to products that conform to International Maritime Organisation (IMO) type approval.